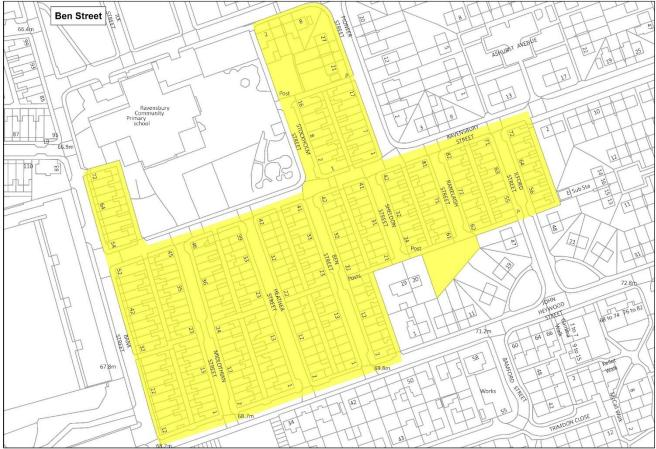
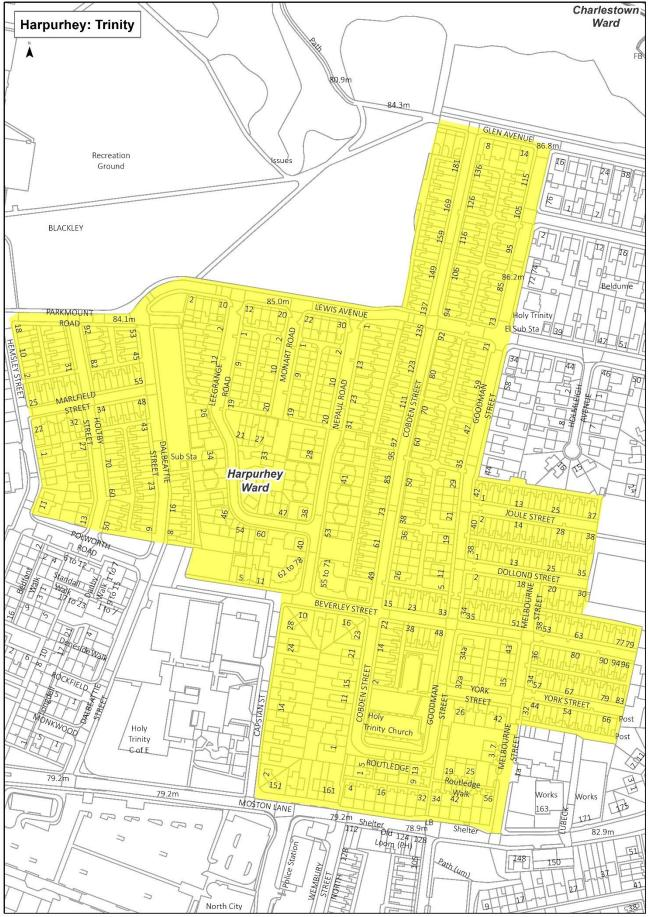
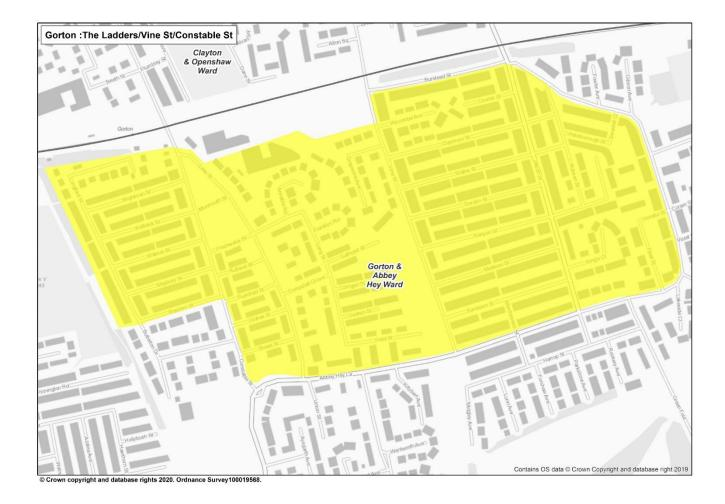
Appendix 2 Maps of proposed SL areas

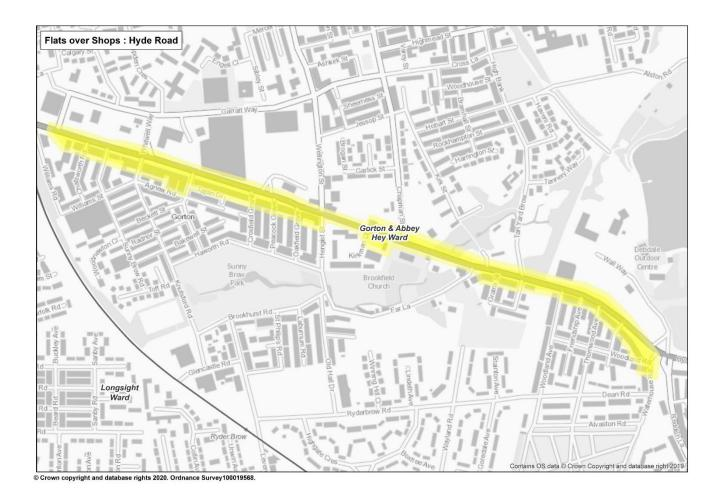


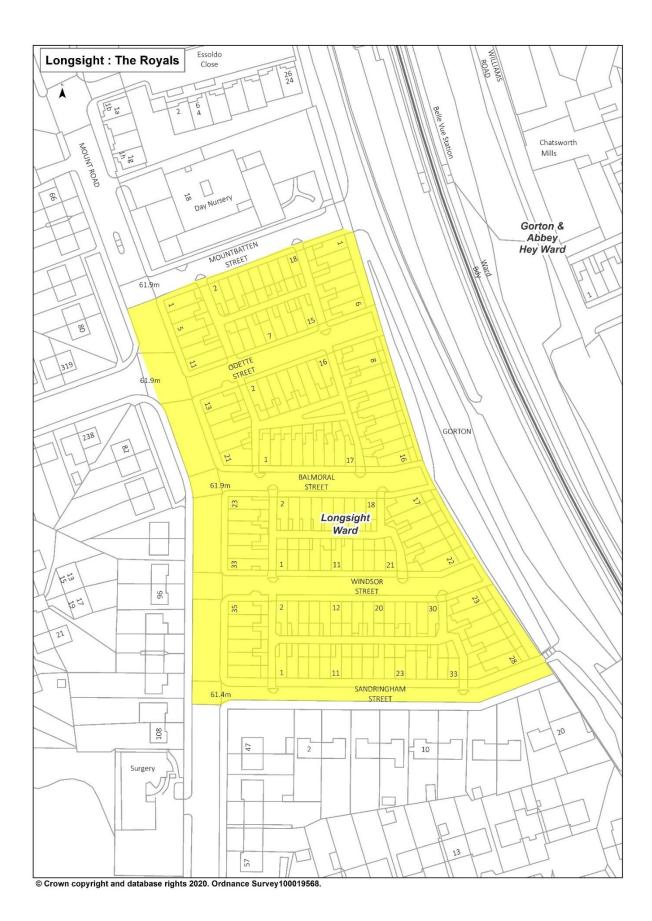
© Crown copyright and database rights 2020. Ordnance Survey100019568.



© Crown copyright and database rights 2018. Ordnance Survey100019568.

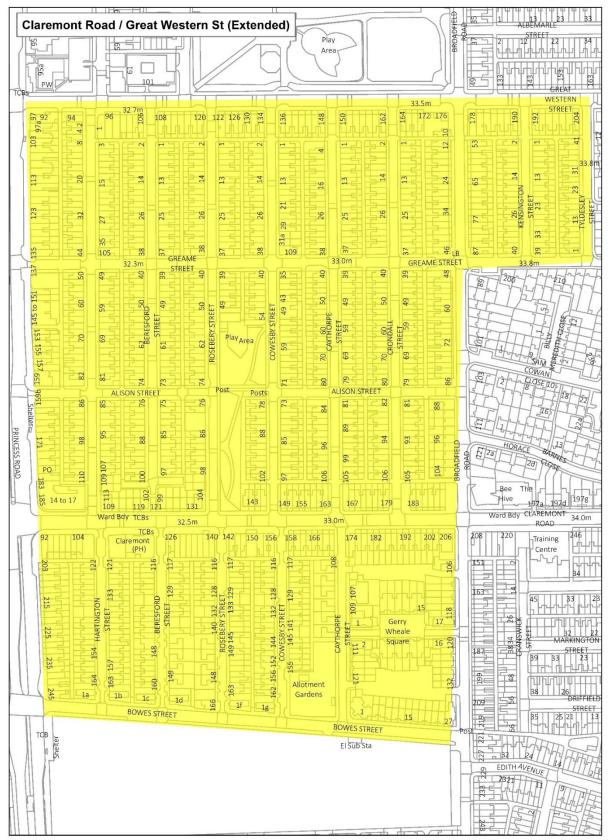




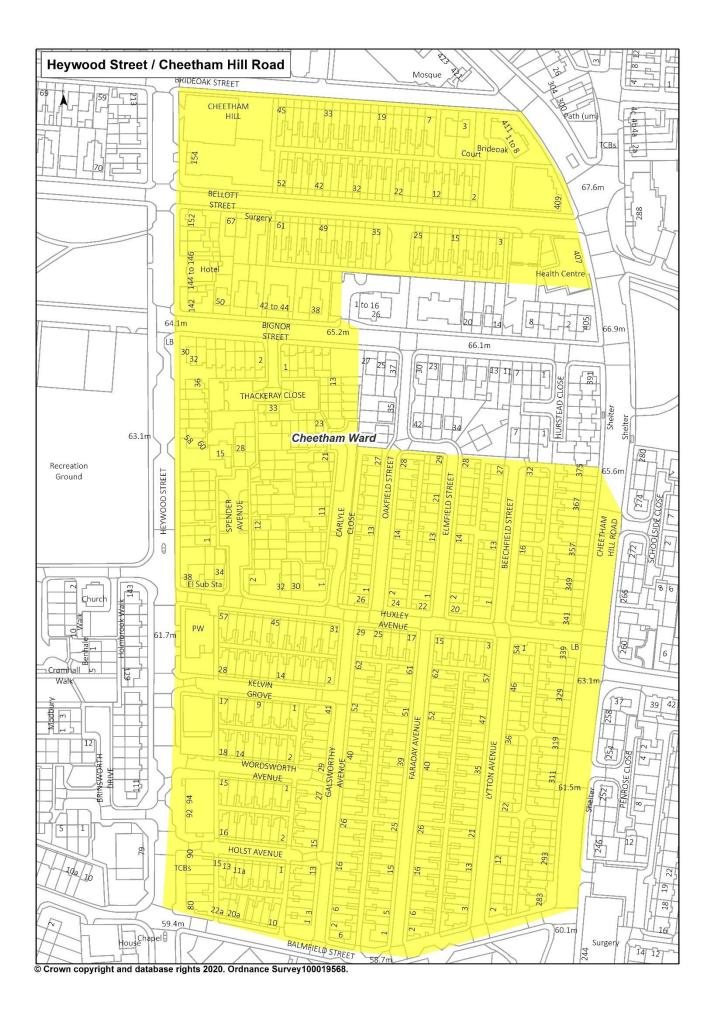


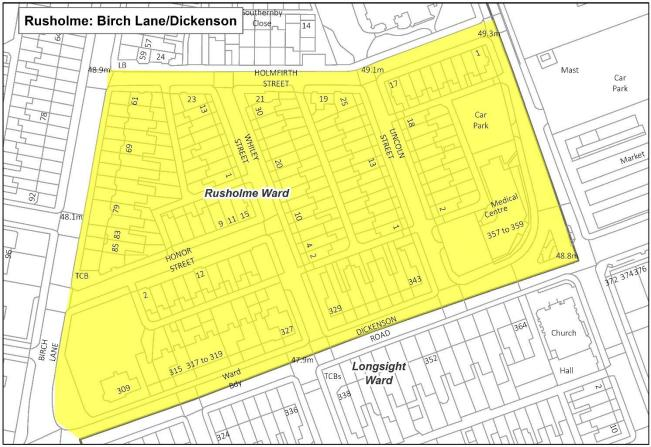


© Crown copyright and database rights 2020. Ordnance Survey100019568.

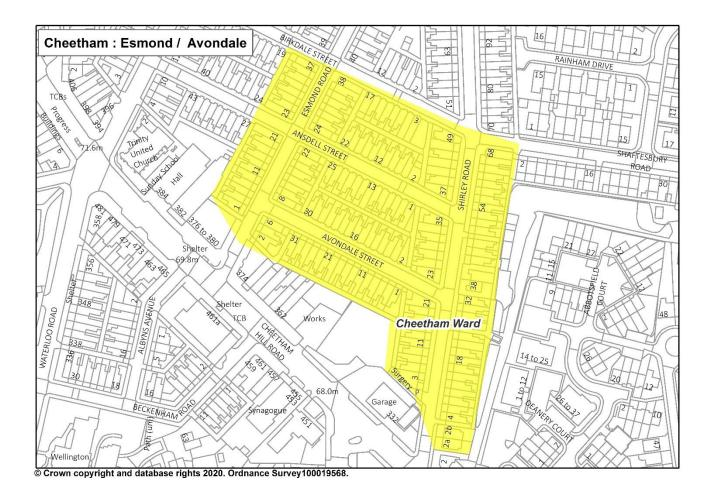


© Crown copyright and database rights 2018. Ordnance Survey100019568.



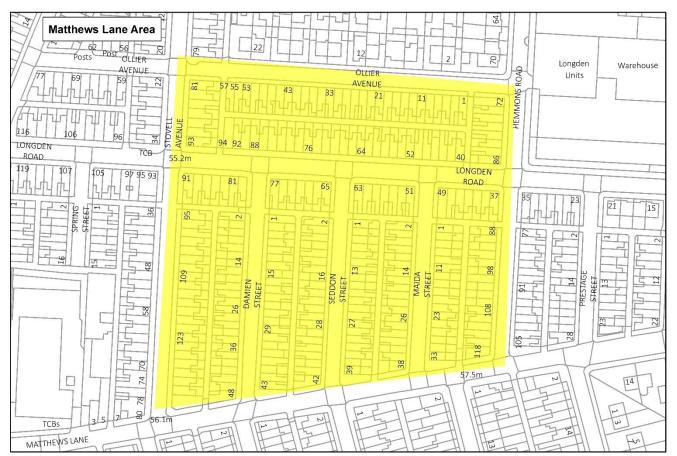


© Crown copyright and database rights 2020. Ordnance Survey100019568.





© Crown copyright and database rights 2020. Ordnance Survey100019568.



© Crown copyright and database rights 2018. Ordnance Survey100019568.